



INTERNATIONAL URBAN COOPERATION (IUC) PROGRAMME



4TH CITY-TO-CITY EVENT

May 17, 2019



CITY OF IOANNINA





Ichinomiya City



Kiso River

Ioannina City



Pamvotida Lake

Sustainable Mobility and Transport

Joint Project 1:

Enhance bicycle network connectivity

Joint Project 2:

Vitalize waterfront development







Population 385,101 (As of May 1st 2019)

Land area
113.82 km2
East to west:
15.3 km
North to south:
13.3 km













The Kiso River, a symbol of the city, flows through the northwestern part of the city, and a cycling road is installed along the River.

[Joint project 1 Utilization of Waterside Space]






People and bicycles cannot approach the River due to the revetment.

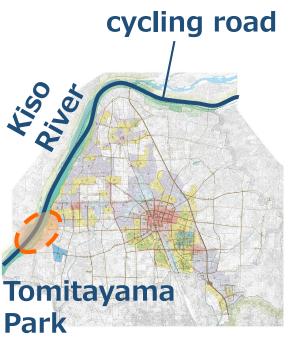
[Joint project 1 Utilization of Waterside Space]



In order to make the waterfront space user-friendly, a cycling road along the River is being maintained. Additionally, the maintenance plan for Tomitayama Park is under contemplation.









[Joint project 2 Utilization of Bicycles]



Many bicycle accidents in Ichinomiya City.

	Number of accidents (Number/year · 1,000 persons) 2010~2013
National Average	1.07
Ichinomiya City	1.93



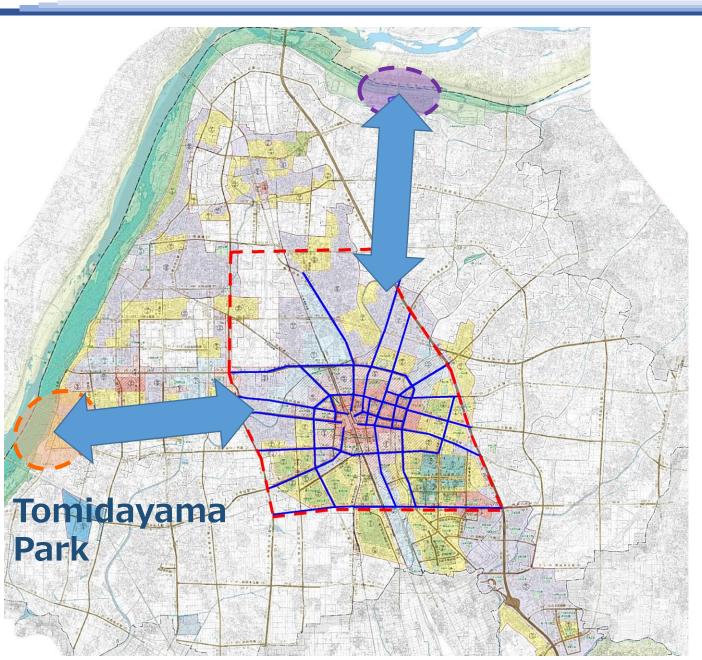


Installation plan of bicycle lanes in the City is under contemplation.



[Joint project 2 Utilization of Bicycles]





Identified the importance of waterfront space accessibility

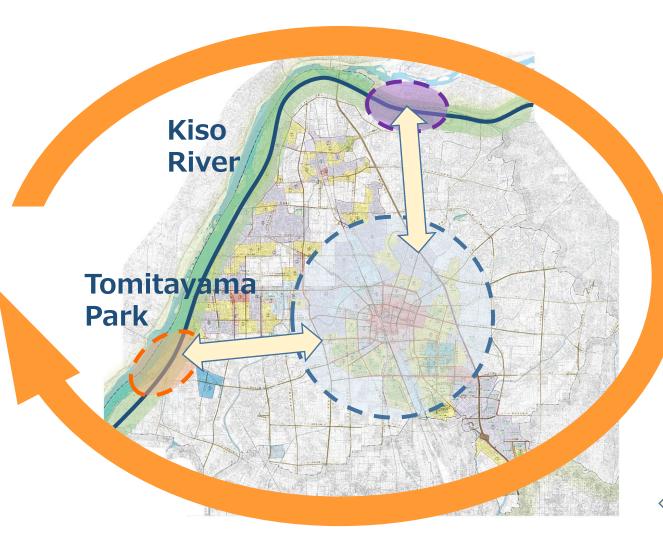


Added bicycle network to the waterfront in the plan





Each measure shows a synergetic effect



Cycling road



138 tower park
Base of utilization of
bicycle and waterfront



Bicycle lanes development in urban area



Bicycle lanes development from urban area to waterfront





Ioannina City makes good use of the waterfront environment.







Geographical location











Population

- One of the 10 largest municipalities in Greece with a population of 112.486
- •A well balanced population between women (52%) and men (48%)
- •A **strong educational background** with 21,28% of the population holding a university degree, a masters or a Ph.D





Project 1



- •The Urban and Periurban waterfront make a total of approx. 33km.
- Peri-urban 17 km /Urban 17 km
- Existing bike infrastructure: 6,5 km
- •New project: 3 km





Project 1.1



- Study area of 2,9 km
- width of bike road2,5 m
- Width of pedetrian route 3,5 m
- Intense urban landscape


Pamvotis Lake and Current situation





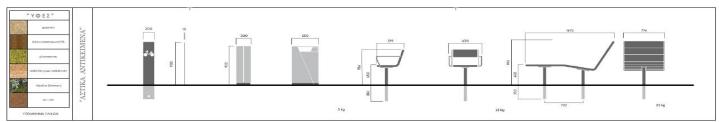
[Joint project 2 Utilization of Bicycles]



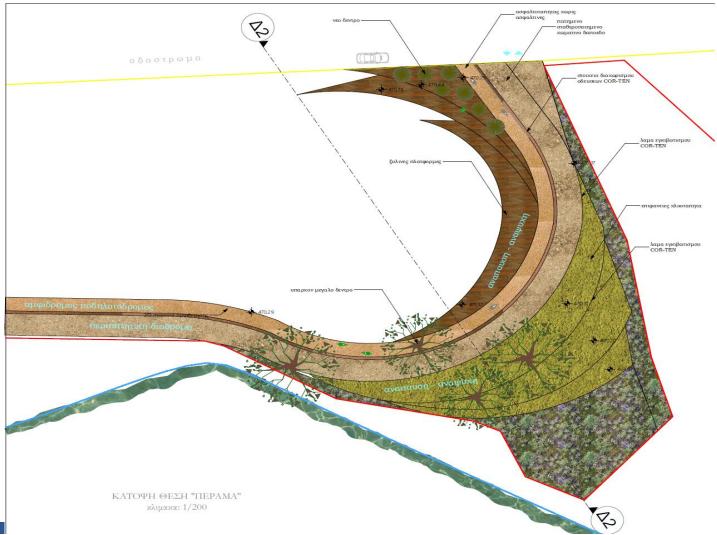


[Joint project 2 Utilization of Bicycles]







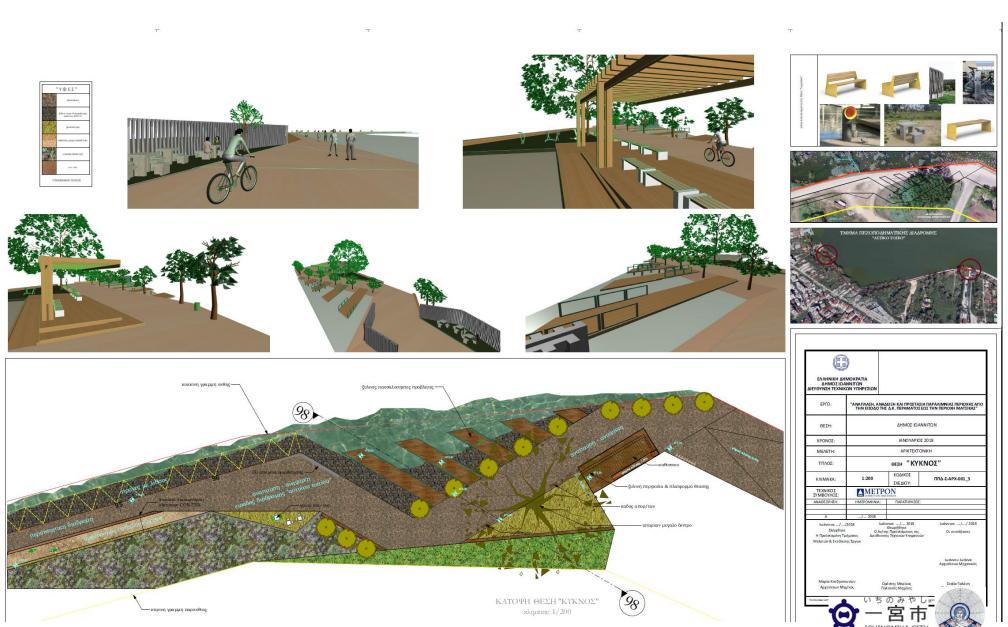




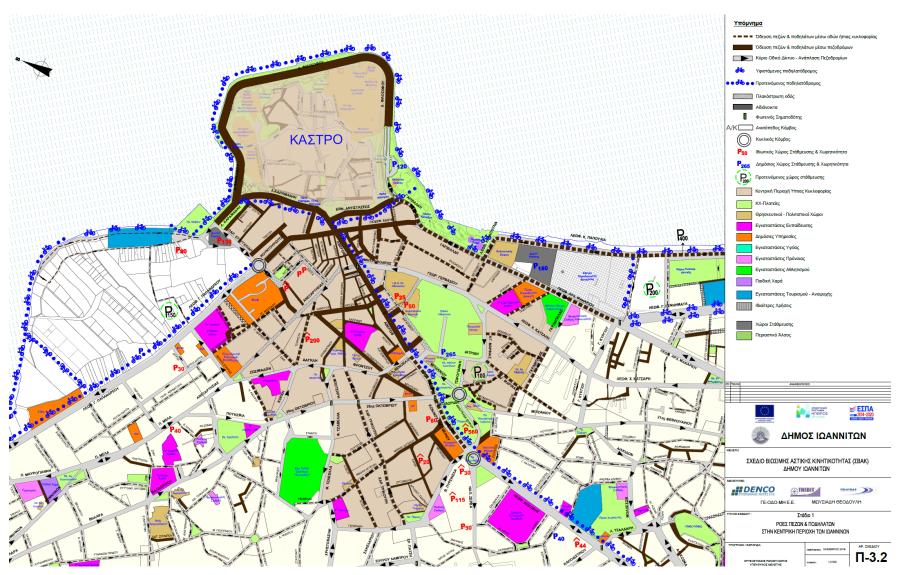


Design of the new project in Ioannina









In Ioannina City, a plan for the maintenance of the park is being developed on the shore of the lake.





We exchange opinions about our plans for a waterside space that utilizes a cycling road and improve each other's plan.



 Strengthen the cities' relationships in order to be able to exchange good practices and both learn from our mistakes.

2. Sustainable Urban mobility

3. Innovative business models for promoting tourism and the general economic growth of the cities as well as people exchange and cultural industry.



1. Strengthen the cities' relationships in order to be able to exchange good practices and both learn from our mistakes.

1.1 Activity Name:	Organize common knowledge exchange activities	
1.1. Action or Pilot Name:	Capitalize on a common knowledge platform	
Sub-Activity 1.1.1	Organize common webinars on policy frameworks, which may be adopted by each city	
Sub-Activity 1.1.2	Upload designs, actions and ideas on the IUC platform	



2. Sustainable Urban mobility.



2.1. Action	or	Pilot
Name:		

Integrated Action Plan on Urban Mobility – A joint experiment between an EU and a Japanese city with common targets



Sub-Activity 2.1.1	Create the contents of the Integrated Action Plan to tackle common challenges
Sub-Activity 2.1.2	Organize a webinar on the Integrated Action Plan
Sub-Activity 2.1.3	Create a data-base of good design practices for infrastructure planning / good practices in EU and Japanese cities



3. Innovative business models for promoting tourism and the general economic growth of the cities as well as people exchange and cultural industry

3.1 Activity Name:

Common Integrated Action Plan



3.1. Action or Pilot Name:

Identify and **Adopt** Innovative business models



Sub-Activity 2.1.1	Identify (at least) an Innovative business model
Sub-Activity 2.1.2	Develop the methodology to adopt it
Sub-Activity 2.1.3	Organize open meeting with interested stakeholders in order to inform them about new business niches in the projects planned





INTERNATIONAL URBAN COOPERATION (IUC) PROGRAMME

4TH CITY-TO-CITY EVENT

ありがとうございました。



ΕΥΧΑΡΙΣΤΟΥΜΕ ΠΟΛΥ



CITY OF IOANNINA

THANK YOU.

