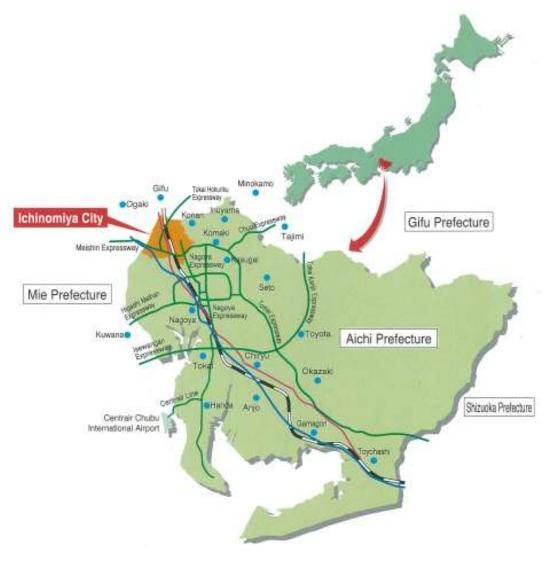
Outline of Ichinomiya city

(1) Geographical location (2) Population




385,777 As of April 1st 2018

(3) Land area113.82 square kilometers

East to west: About **15.3** kilometers North to south: About **13.3** kilometers

Masumida Shrine





During the Heian period, when a provincial governor first came to the area, the first temple he visited to pay homage, became known as 'Ichinomiya'. This is the origin of the city's name.

Kiso river



The Kiso River flows through the northwestern part of the city.

Textile Festival Ichinomiya Star Festival



Ichinomiya Star Festival (Tanabata) is held at the end of July every year. The whole city gets involved and attracts crowds of over one million people.


Textile industry



Ichinomiya is blessed with a mild climate and the clear flowing Kiso River. For this reason, the textile industry has a long, well developed history. **Environment improvement using the nature of Kiso River**

Kiso river cycling road

A Cycling road in the northwest of Ichinomiya, following the Kiso River and around 18 kilometers in length. This area has a rich natural environment and a historical and cultural heritage related to the river, and a park with 138 tower which is the symbol tower of the city.



Environment improvement using the nature of Kiso River

Mizubering138 project

Creating appeal by utilizing precious resources of Kiso River Nature, History, Culture, leisure, sports

Ichinomiya Stand Up Paddleboard Citizen Competition

Various events are held surrounding fireworks displays





Summer holiday brave fishermen!







	April 24 th (tue)		April 25 th (wed)		<u>April 26th(thu)</u>
	AM Move to Ichinomiya City		Observe the Ichinomiya City Museum		Discussion
			Observe the 138 Tower Park		
			Lunch		Lunch
	PM Meeting with the mayor		Observe the Ichinomiya Recycle Center		NEXCO Central Nagoya Office Road Control Center
-			Observe the Textile Material Center		
	Discussion		Discussion		Observe Kiso river
			Reception		